

ACADEMIC YEAR2021-2022



ICT TOOLS FOR EFFECTIVE TEACHING LEARNING PROCESS

Virtual Lab Exercise Based PCE Activity

Name : D.Parkavi

Roll no : 20CS36

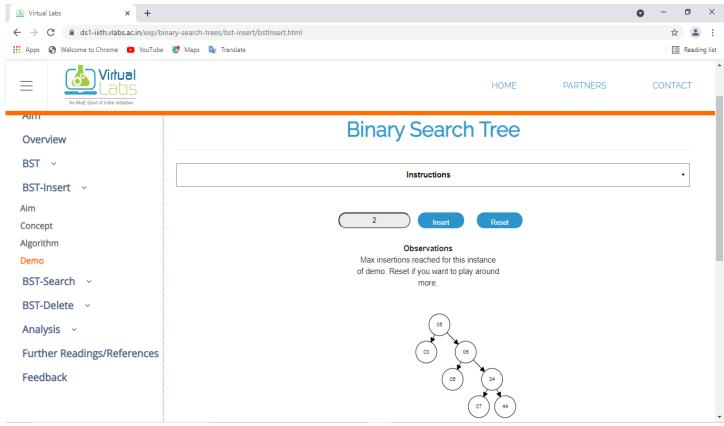
Subject : Data Structures

Subject code: CS8391

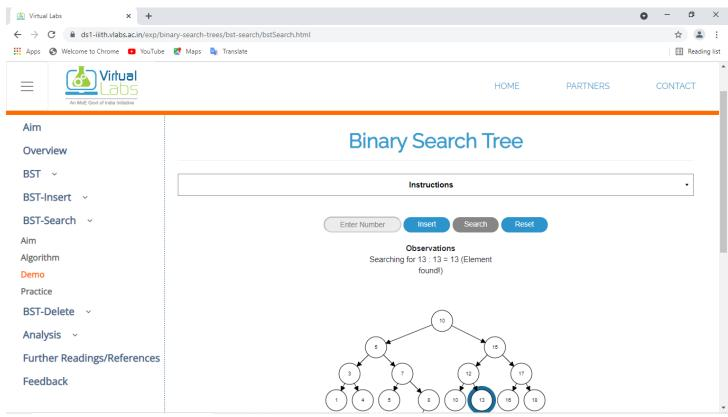
Experiment-1

Perform the binary tree insertion, deletion, searching

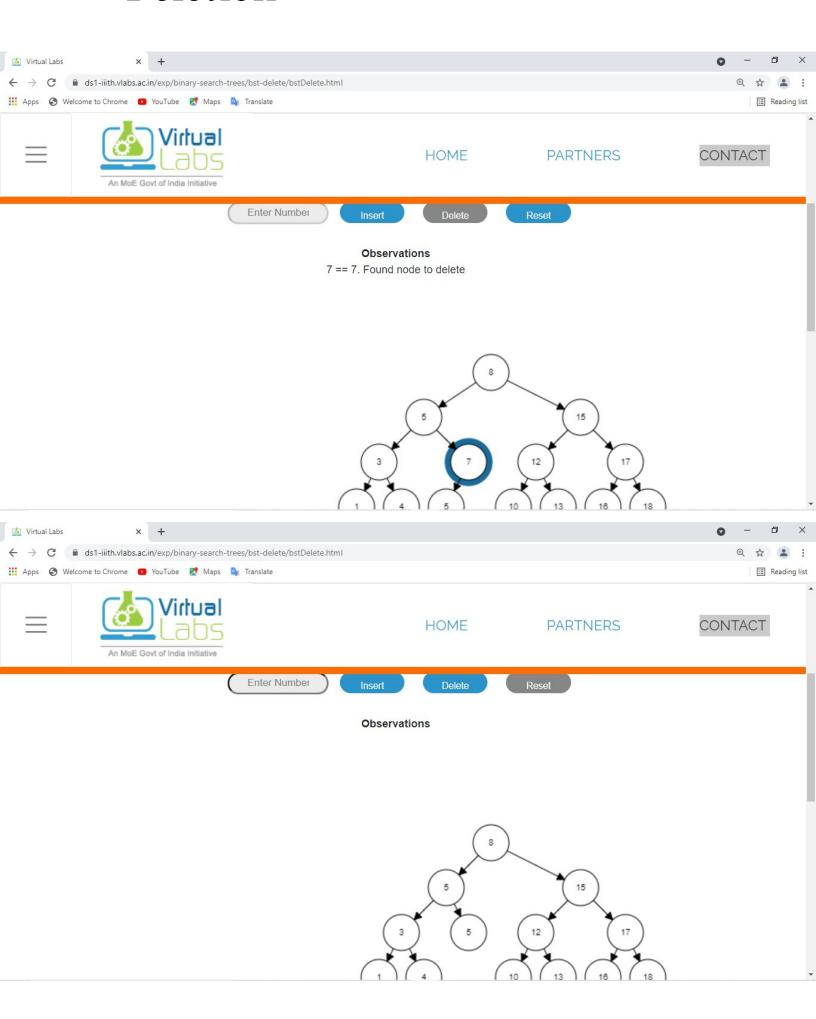
Insertion



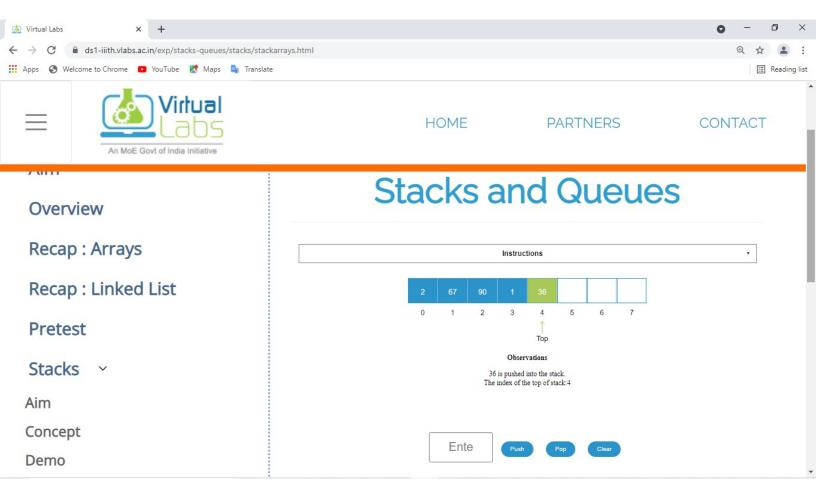
Searching



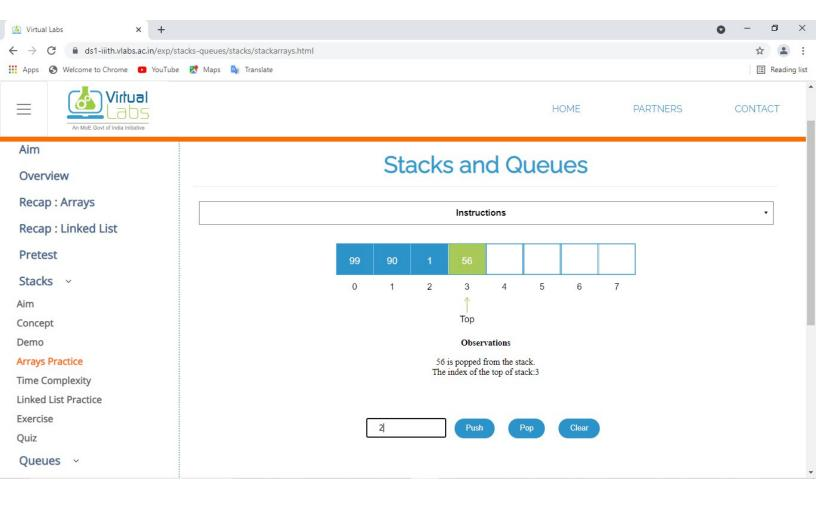
Deletion



Experiment -2 Performed array based implementation of stack Insertion operation

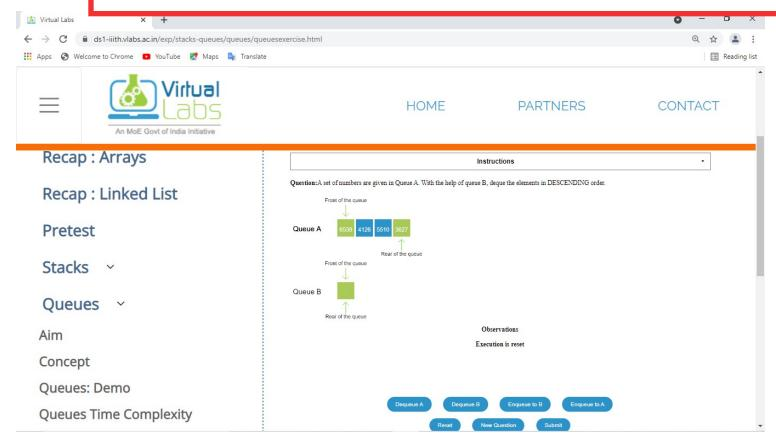


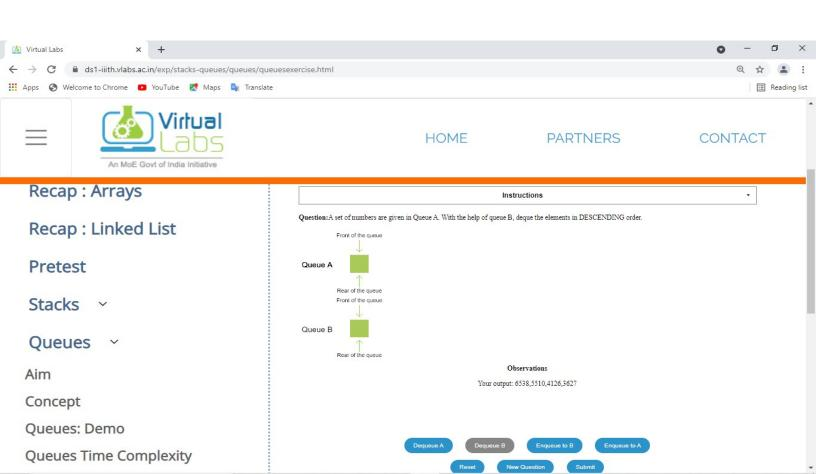
Deletion operation



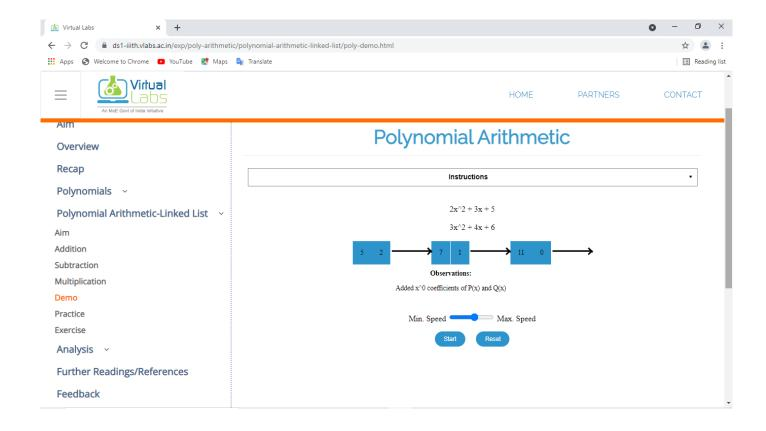
Experiment-3

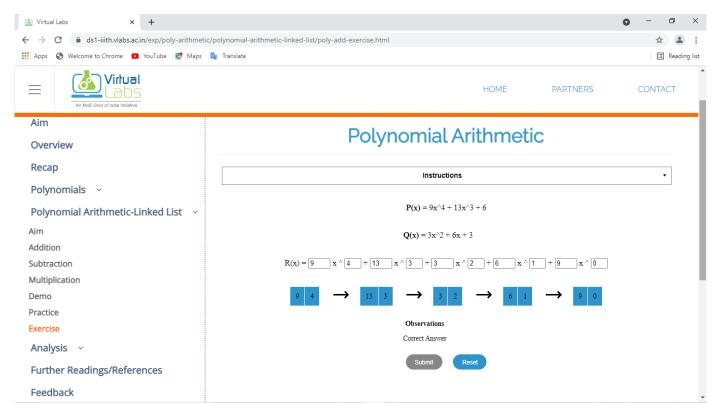
A set of numbers are given in Queue A.with the help of Queue B, deque the elements in DESCENDING order

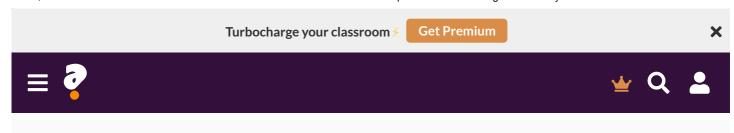




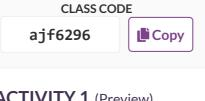
Experiment-4 Perform various polynomial operationsAddition, subraction, Multiplication



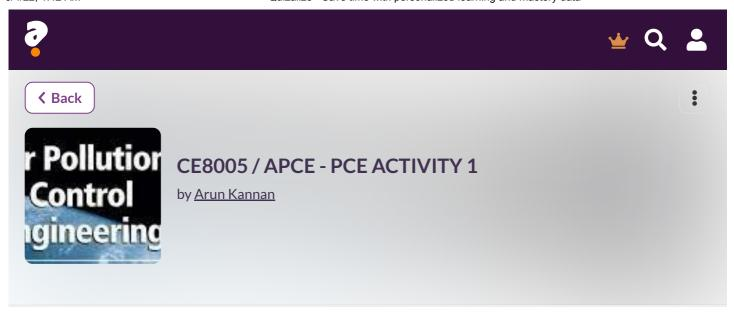




Activities for My first class







See how the quiz game looks to students

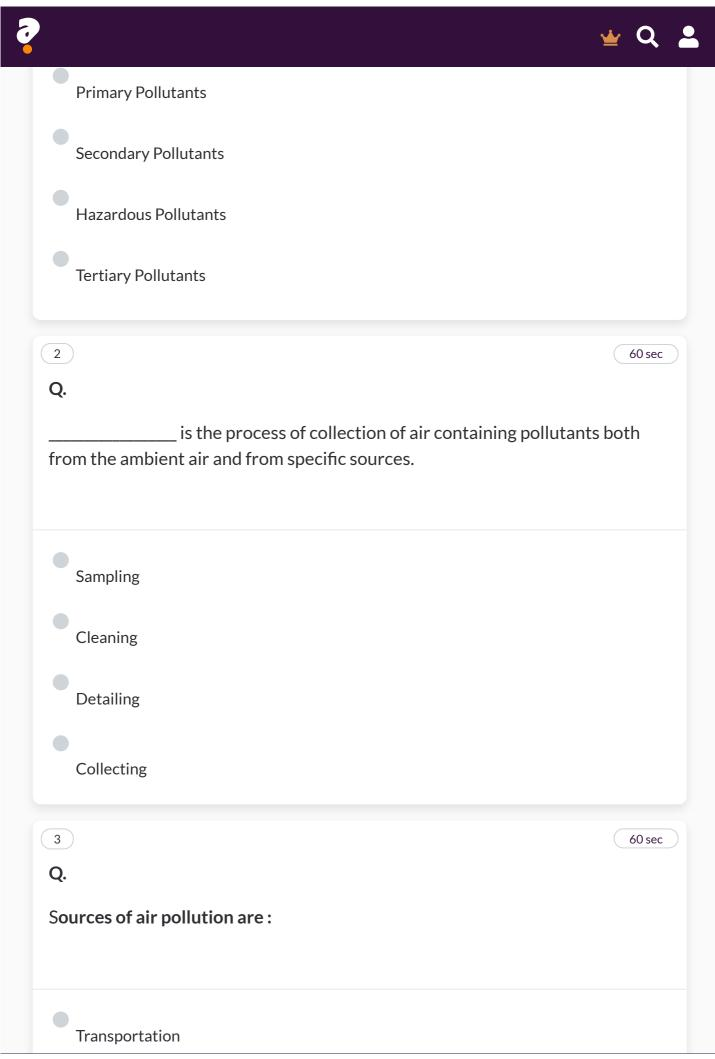
Preview this quiz

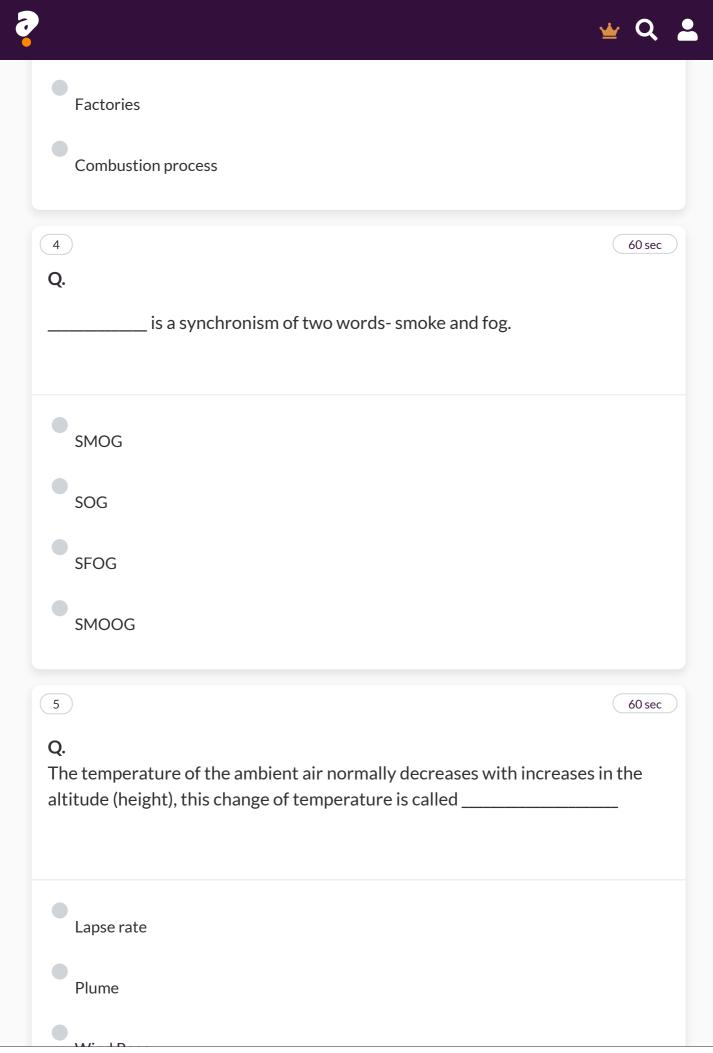
Give to students

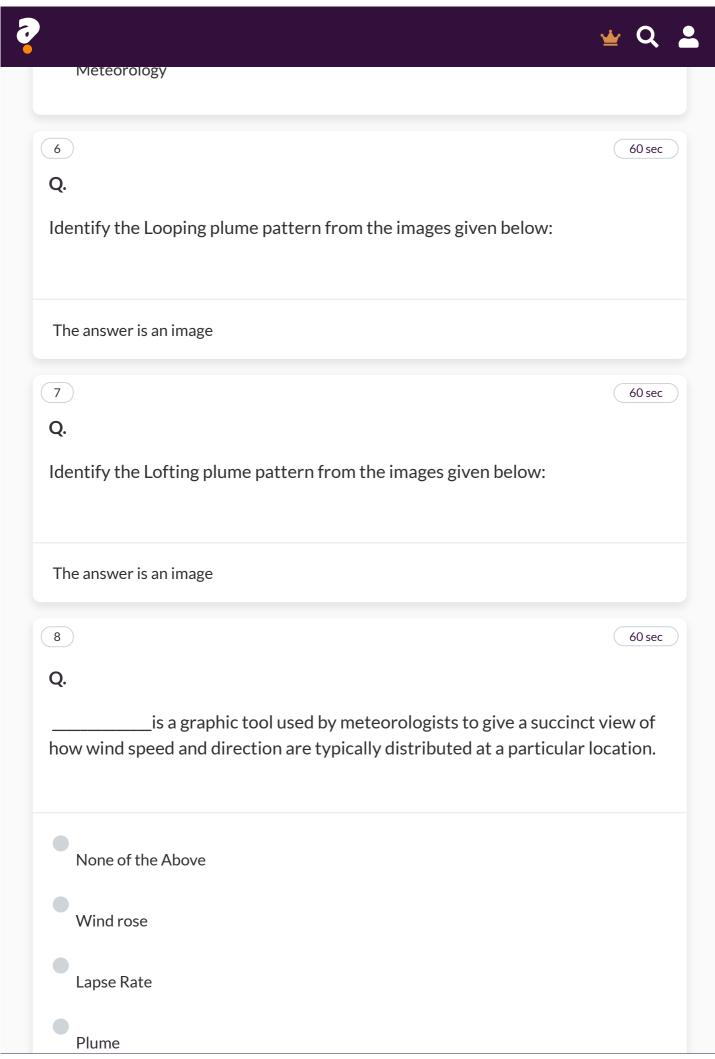


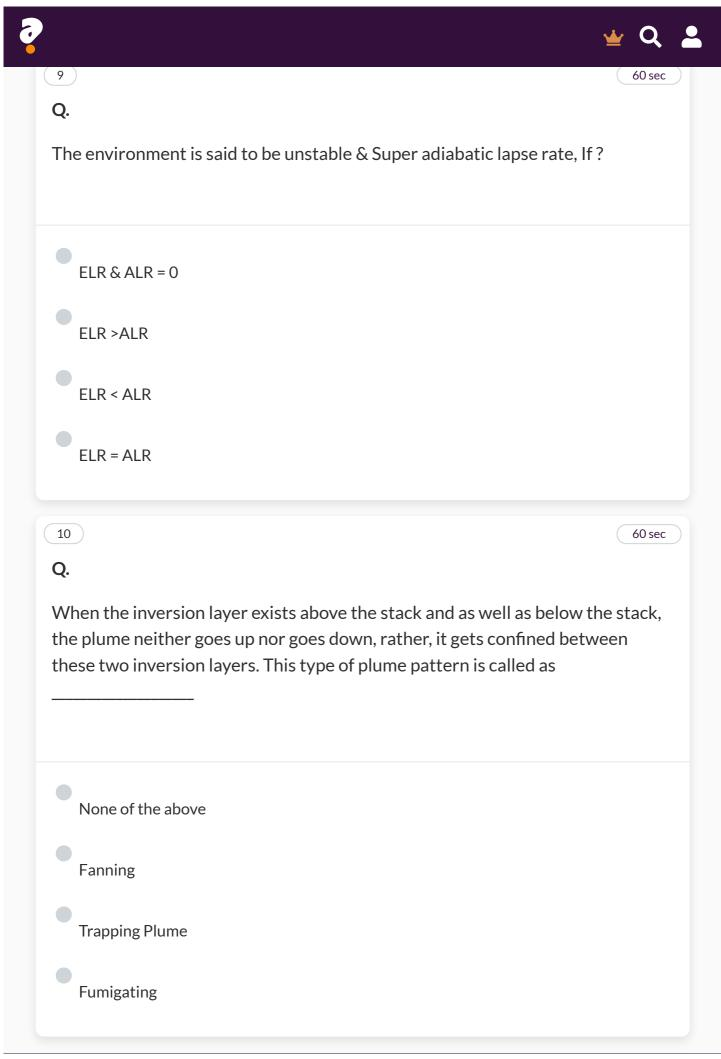
Assigned 1 time











C Play again

See all activities



You got 100% (10/10)

on CE8005 / APCE - PCE ACTIVITY 1

May 4, 2022 1:36 AM

80% 1st try → 100% 2nd try

That's a great result! You've outdone yourself, answering 25% more questions correctly this time.

You've mastered this topic, so let's work on something else!

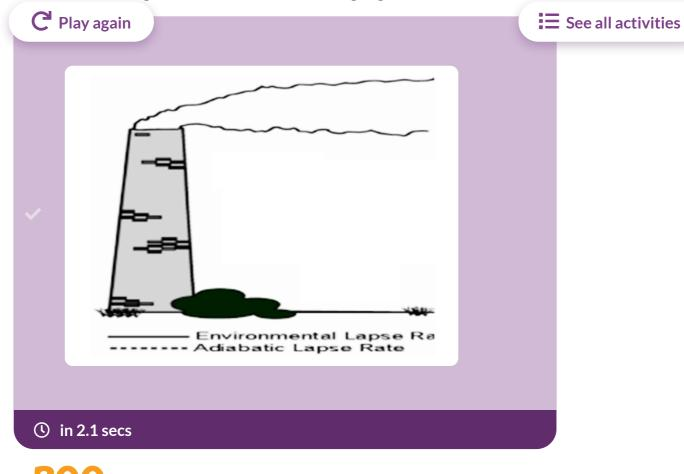
1st try 80%

2nd try 100%

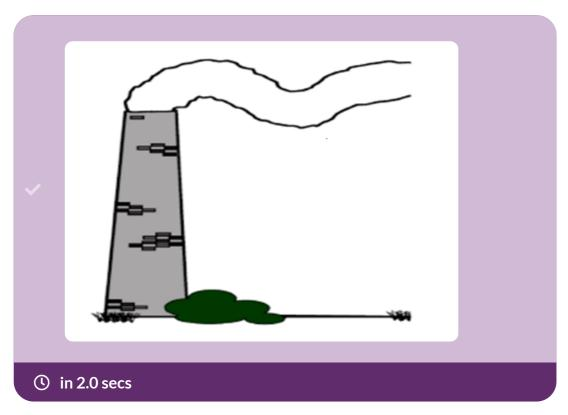
You got

2000 points

Identify the Lofting plume pattern from the images given below:



Identify the Looping plume pattern from the images given below:







Pollutants which are formed when primary pollutants undergo chemical changes in the atmosphere are called as?



When the inversion layer exists above the stack and as well as below the stack, the plume neither goes up nor goes down, rather, it gets confined between these two inversion layers. This type of plume pattern is called as

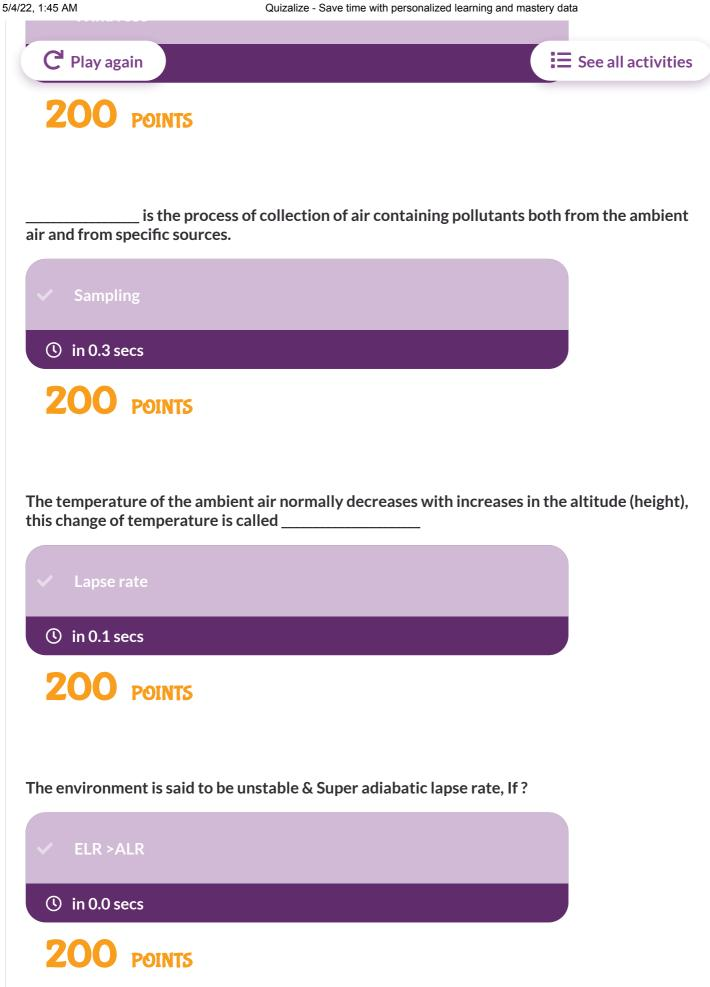


Sources of air pollution are:



is a graphic tool used by meteorologists to give a succinct view of how wind speed and direction are typically distributed at a particular location.





is a synchronism of two words-smoke and fog.



J.PREMKUMARi42

M.JAYASEELANie08

R.KARTHIKEYAN 20

JANANI. T. S_06 iew

S.ARUNPRASADe04

KURALARASAN 609

F.DANIEL NAVISe1/9

S.SANTHOSH_15ew

R.Rengeswari_1/3ew

S.DIVYA_05 view

n.jayachandran/iew

P.SATHYA -16 view

R.VIMAL_18 view

rubika.m-14 view

B.Agalya-01 view

M.ARUNKUMAR: 03

P.STALIN_17 view

S.ANBUMANI 02W

B.Agalya_01 view

R.MADHUMITHAv10

M.MONIKA_11/iew

1st try 100%

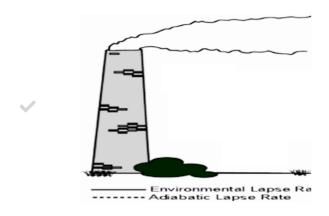
May 4, 2022 2:19 PM

R.MADHUMITHA_10 got 10 out of 10, first try on CE8005 / APCE - PCE **ACTIVITY 1**

View Results Table

R.MADHUMITHA_10 got 1967 POINTS with these

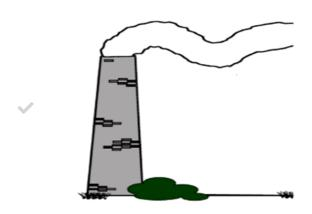
Identify the Lofting plume pattern from the images given below:





167 POINTS

Identify the Looping plume pattern from the images given below:



U in 0.9 secs

200 POINTS

______is a graphic tool used by meteorologists to give a succinct view of how wind speed and direction are typically distributed at a particular location.



U in 0.7 secs

200 POINTS

The temperature of the ambient air normally decreases with increases in the altitude (height), this change of temperature is called ______

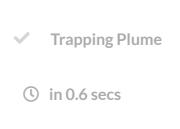
Lapse rate



in 0.7 secs

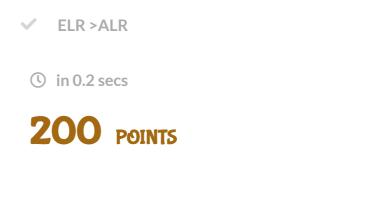
200 POINTS

When the inversion layer exists above the stack and as well as below the stack, the plume neither goes up nor goes down, rather, it gets confined between these two inversion layers. This type of plume pattern is called as



200 POINTS

The environment is said to be unstable & Super adiabatic lapse rate, If?



_____ is a synchronism of two words- smoke and fog.



in 0.0 secs

200 POINTS



Sources of air pollution are:

- ✓ All the Above
 - (in 0.0 secs

200 POINTS

_____ is the process of collection of air containing pollutants both from the ambient air and from specific sources.

- ✓ Sampling
 - (in 0.0 secs

200 POINTS

Pollutants which are formed when primary pollutants undergo chemical changes in the atmosphere are called as ?

- Secondary Pollutants
 - (in 0.0 secs

200 POINTS



Results Table

Average score: 81%

| First | Highest first /10 | | Identify the Lofting plu | The environment is saic | Identify the Looping plu | is a graphi | The temperature of the | When the inversion lay | Pollutants which are fo | is the p | is a synchr | Sources of air pollutior |
|------------|---|-------------------|--------------------------|-------------------------|--------------------------|-------------|------------------------|------------------------|-------------------------|----------|-------------|--------------------------|
| Attempt | | | | _ | _ | , | _ | > | ш. | ı | I | S |
| Completed | | | | | | | | | | | | |
| Attempt #1 | S.DIVYA_05 view | 10/10 | ~ | / | / | / | / | / | \ | ~ | / | ~ |
| Attempt #1 | R.Rengeswari <u>/</u> ĭ£3/ | 10/10 | ~ | ~ | ~ | ~ | ~ | ~ | ~ | ~ | ~ | ~ |
| Attempt #1 | B.Agalya_01 view | 10/10 | ~ | / | ~ | / | / | / | / | ~ | / | ~ |
| Attempt #1 | R.MADHUMITHA_10 | 10/10 | ~ | ~ | ~ | ~ | ~ | ~ | ~ | ~ | ~ | ~ |
| Attempt #1 | F.DANIEL NAVIS19 | 9/10 | ~ | ~ | ~ | ~ | ~ | ~ | × | ~ | ~ | ~ |
| Attempt #1 | R.VIMAL _18 view | 9/10 | × | ~ | ~ | ~ | ~ | ~ | ~ | ~ | ~ | ~ |
| Attempt #1 | JANANI. T. S_0%w | 9/10 | ~ | / | × | ~ | / | ~ | ~ | ~ | ~ | ~ |
| Attempt #1 | M.ARUNKUMÆR <u>v</u> 03 | 9/10 | × | ~ | ~ | ~ | ~ | ~ | ~ | ~ | ~ | ~ |
| Attempt #1 | S.ANBUMANI <u>'i</u> 02/ | 9/10 | ~ | ~ | ~ | ~ | × | ~ | ~ | ~ | ~ | ~ |
| Attempt #1 | M.MONIKA_1/1ew | 9/10 | × | ~ | ~ | ~ | ~ | ~ | ~ | ~ | ~ | ~ |
| Attempt #1 | KURALARASAN <u>0</u> 09 | 8/10 | ~ | / | ~ | / | / | × | ~ | × | / | ~ |
| Attempt #1 | M.JAYASEELAN₁⊻08 | 8/10 | × | × | ~ | ~ | ~ | ~ | ~ | ~ | ~ | ~ |
| Attempt #1 | rubika.m-14 view | 8/10 | × | ~ | × | ~ | ~ | ~ | ~ | ~ | ~ | ~ |
| Attempt #1 | B.Agalya-01 view | 8/10 | | × | × | ~ | ~ | ~ | ~ | | ~ | ~ |
| Attempt #1 | R.KARTHIKEYAN_20 | 8/10 | ~ | × | ~ | / | × | / | / | ~ | / | ~ |
| Attempt #1 | P.STALIN_17 view | 8/10 | × | ~ | ~ | ~ | × | ~ | ~ | ~ | ~ | ~ |
| Attempt #1 | P.SATHYA -16/iew ze.com/dash/R3JvdXA6/ | 7/10 ZW.JhMTAx | X YzQtYmF | X IMv00Mml | X Rhi WFINz | rltZG,lkMz | cwZDa0M | GNi/activit | v/QWN0a | XZndHk67 | iNIZDa3M | 1/2 |



Results Table

Average score: 81%


| dentify the Lofting | he environment is | dentify the Looping | is a gra | he temperature of | When the inversion | Pollutants which are | ist | is a syr | sources of air pollur |
|---------------------|-------------------|---------------------|----------|-------------------|--------------------|----------------------|-----|----------|-----------------------|
| 7 | \succeq | 0 | | \succeq | > | \sim | İ | İ | ۷, |

Attempt First

Highest first /10

Completed

| Attempt #1 | S.DIVYA_05 view | 10/10 |
|------------|----------------------------|-------|
| Attempt #1 | R.Rengeswari <u>v</u> í£9v | 10/10 |
| Attempt #1 | B.Agalya_01 view | 10/10 |
| Attempt #1 | R.MADHUMITHA_10 | 10/10 |
| Attempt #1 | F.DANIEL NAVIS19 | 9/10 |
| Attempt #1 | R.VIMAL_18 view | 9/10 |
| Attempt #1 | JANANI. T. S_0‰₩ | 9/10 |
| Attempt #1 | M.ARUNKUMAR <u>v</u> 03 | 9/10 |
| Attempt #1 | S.ANBUMANI <u>i</u> 02/ | 9/10 |
| Attempt #1 | M.MONIKA_1/1ew | 9/10 |
| Attempt #1 | KURALARASAIN <u>0</u> 09 | 8/10 |
| Attempt #1 | M.JAYASEELAN:⊻08 | 8/10 |
| Attempt #1 | rubika.m-14 view | 8/10 |
| Attempt #1 | B.Agalya-01 view | 8/10 |
| Attempt #1 | R.KARTHIKEYAM_20 | 8/10 |
| Attempt #1 | P.STALIN_17 view | 8/10 |
| Attempt #1 | P.SATHYA -16/iew | 7/10 |









DEPARTMENT OF CIVIL ENGINEERING

GI8014 – GEOGRAPHIC INFORMATION SYSTEM

III YEAR CIVIL / V SEM

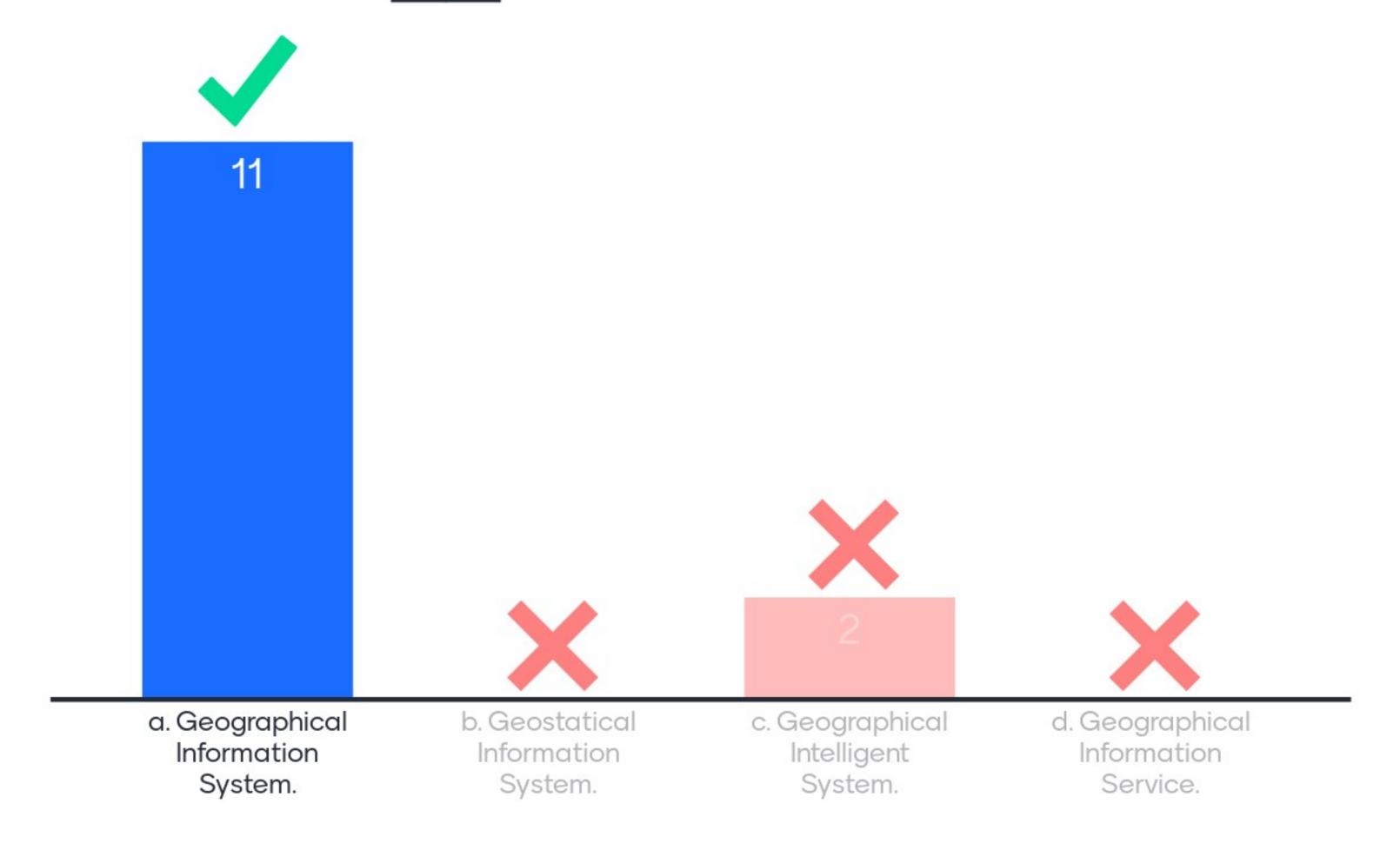
PCE ACTIVITY - ONLINE QUIZ

STAFF INCHARGE
ARUN.K
AP/CIVIL

PCE ACTIVITY - ONLINE QUIZ

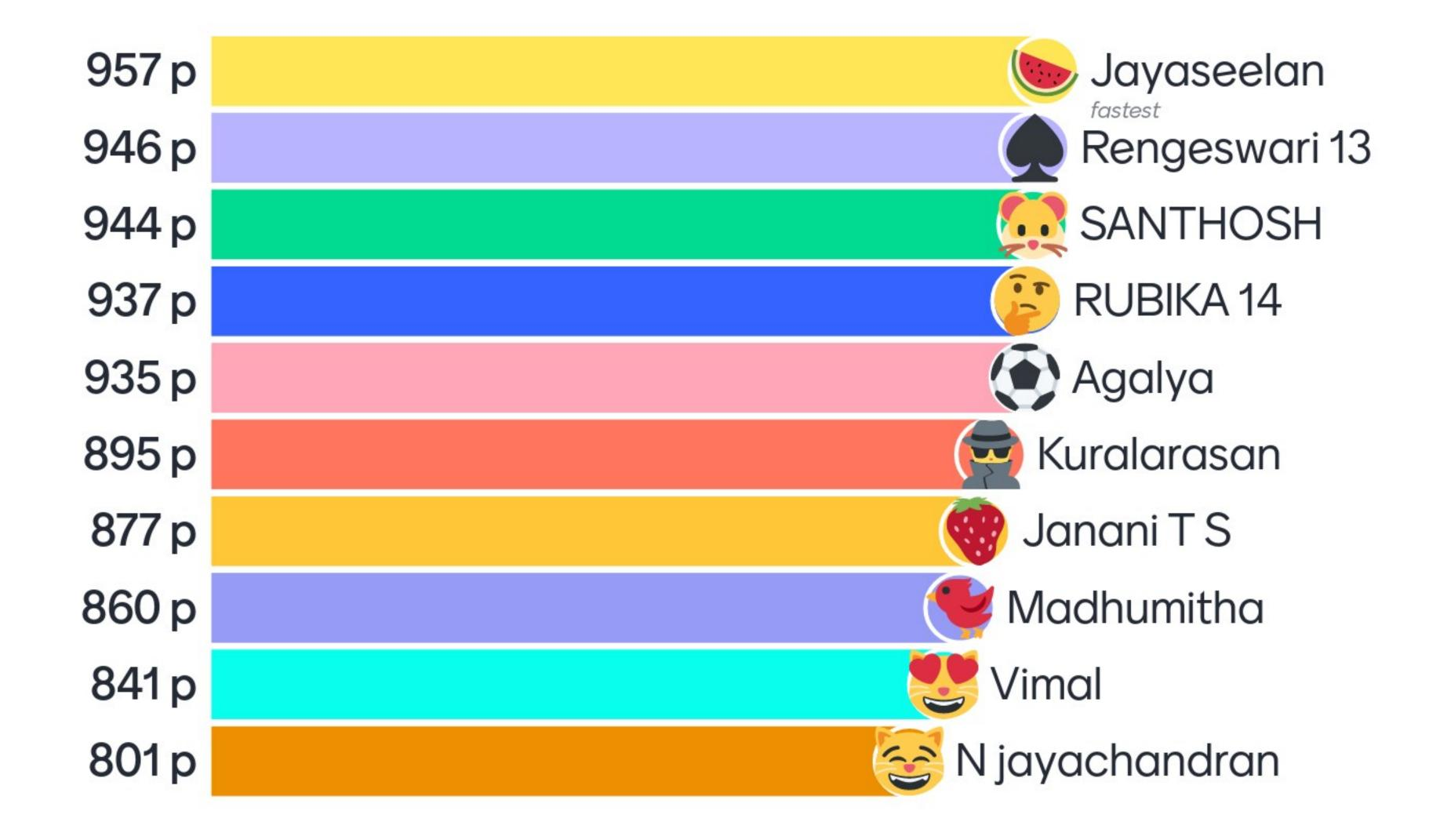


GIS stands for





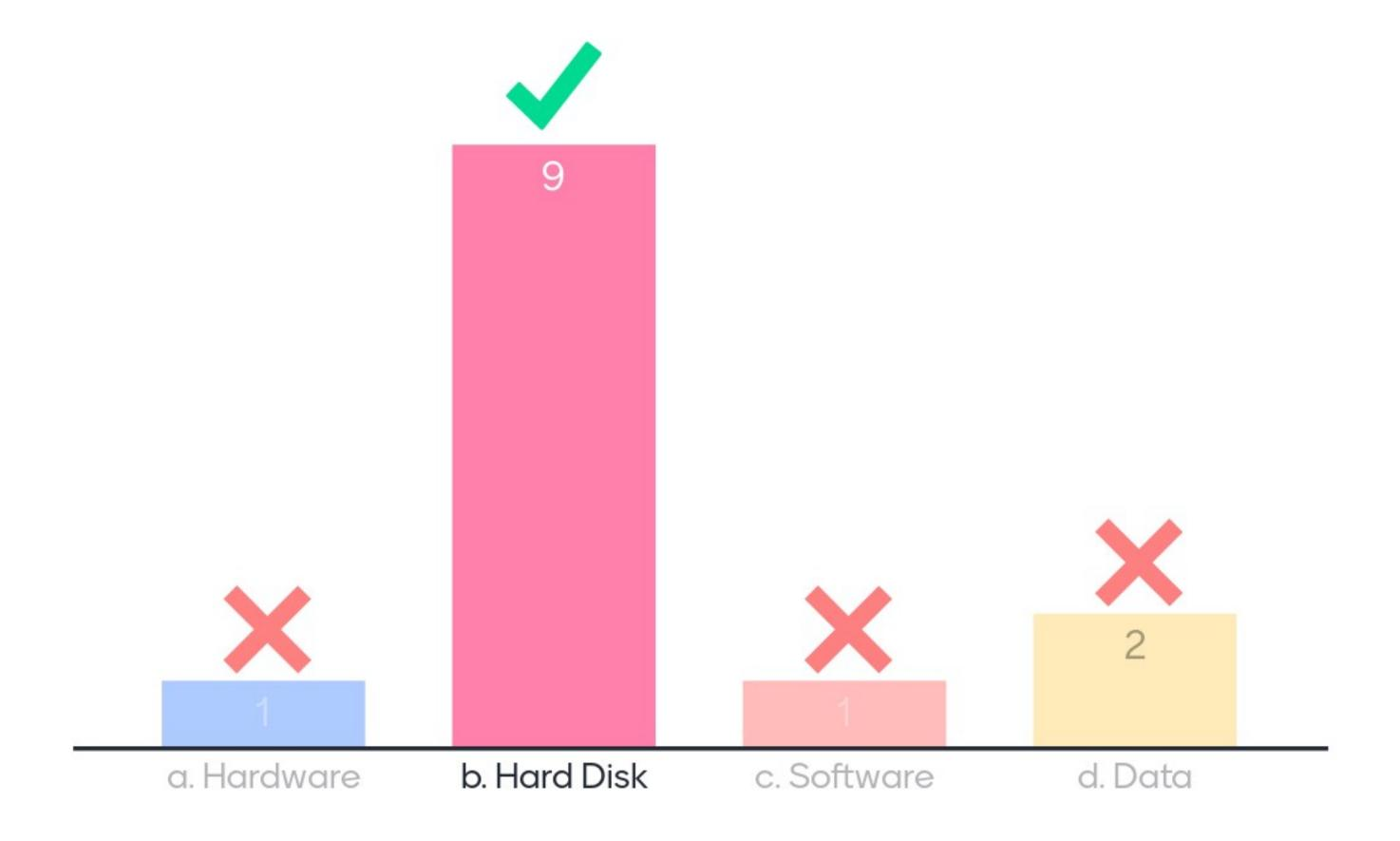
Leaderboard





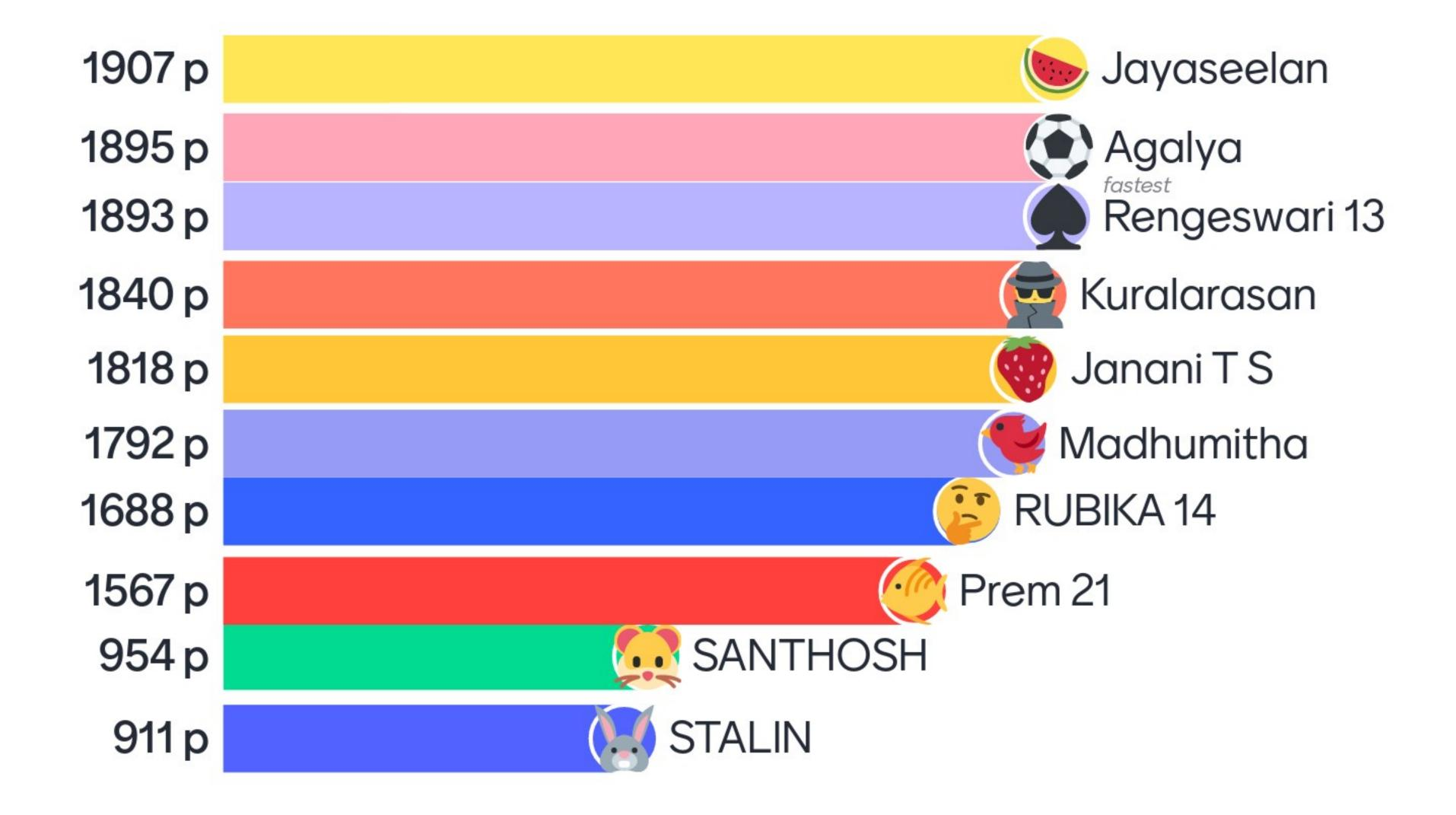
Mentimeter

Which of the following is not a component of GIS?



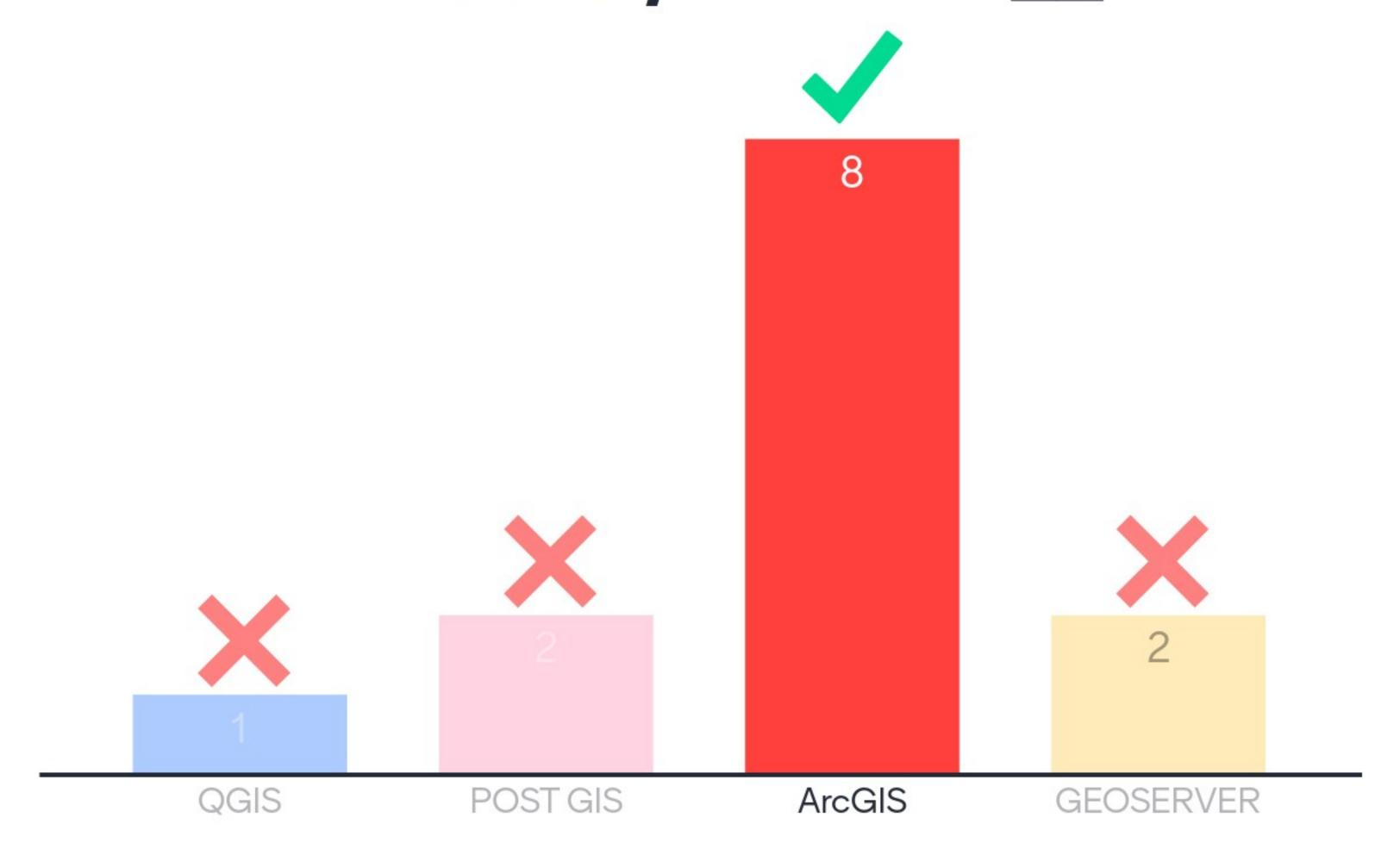


Leaderboard



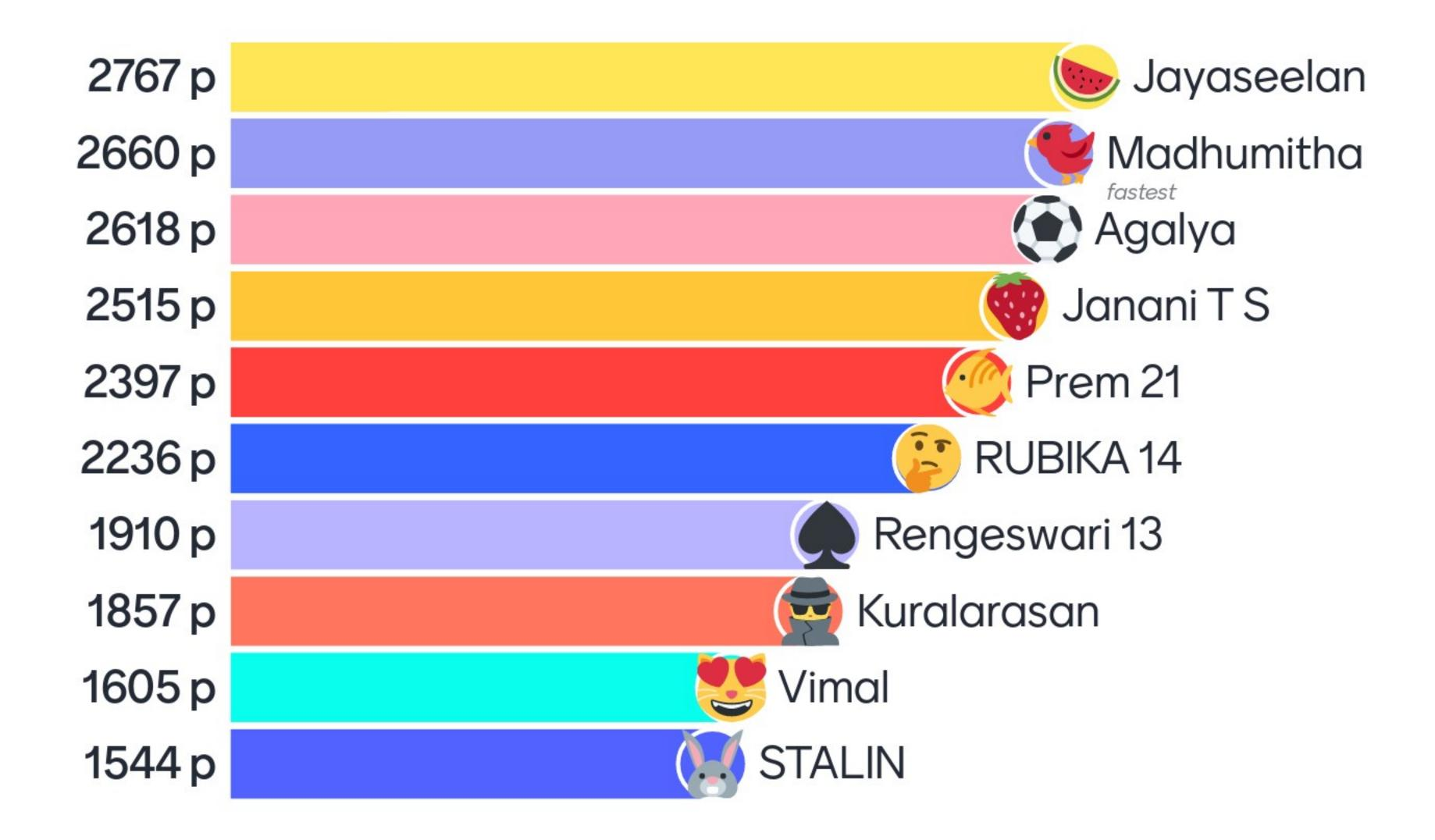


GIS software owned by ESRI is ___



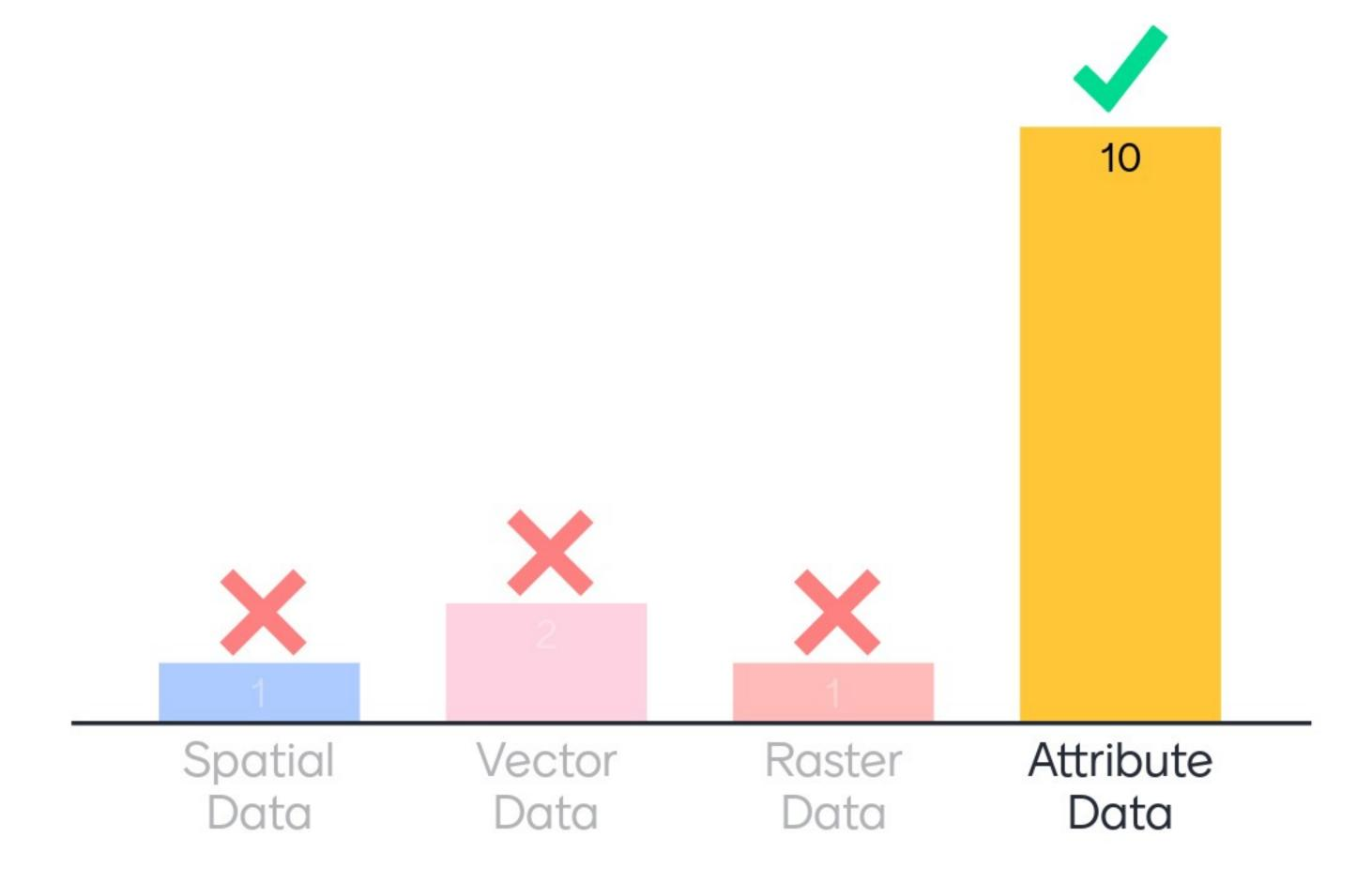


Leaderboard



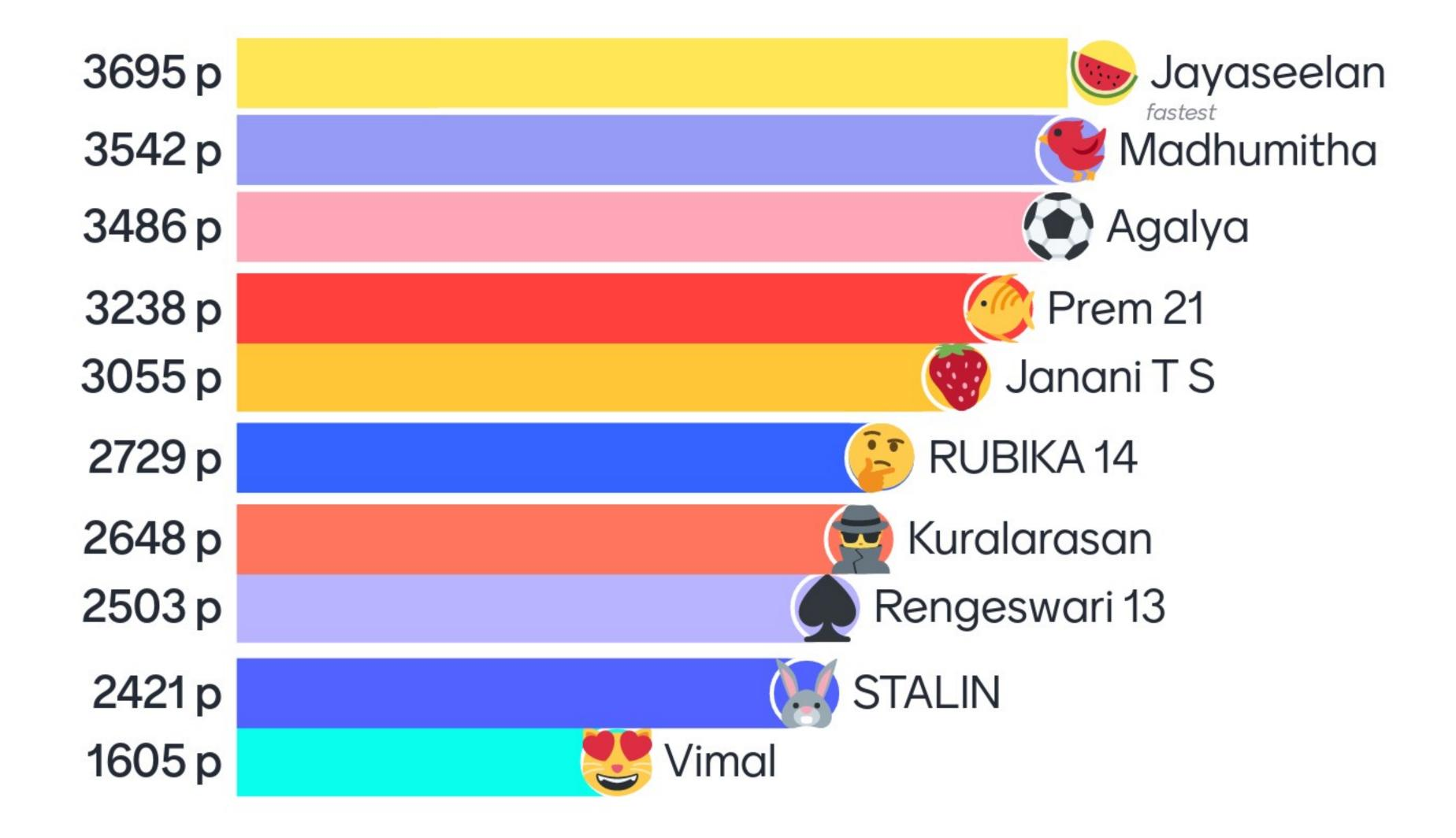


This data is also called as Non-Spatial Data





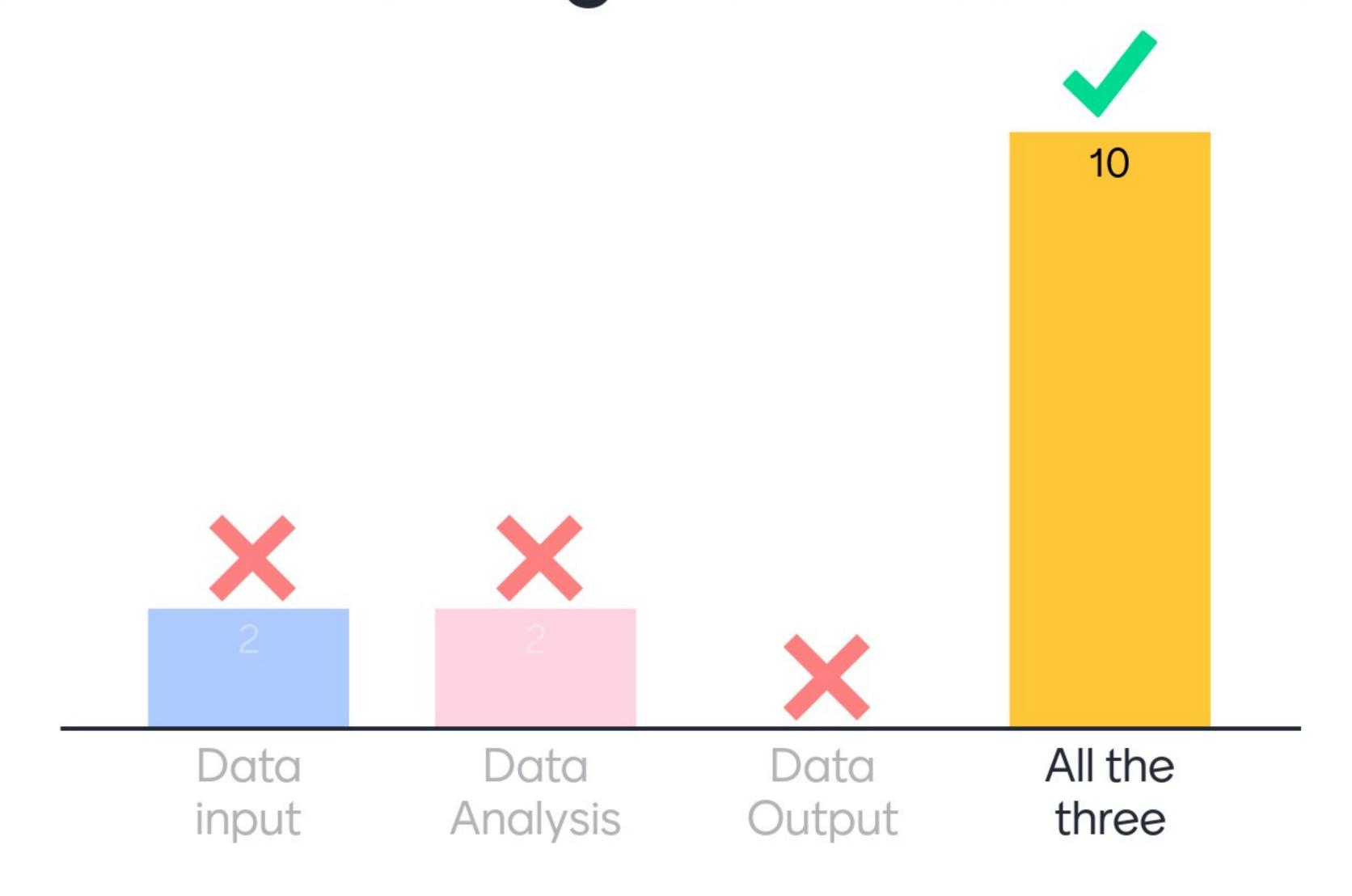
Leaderboard





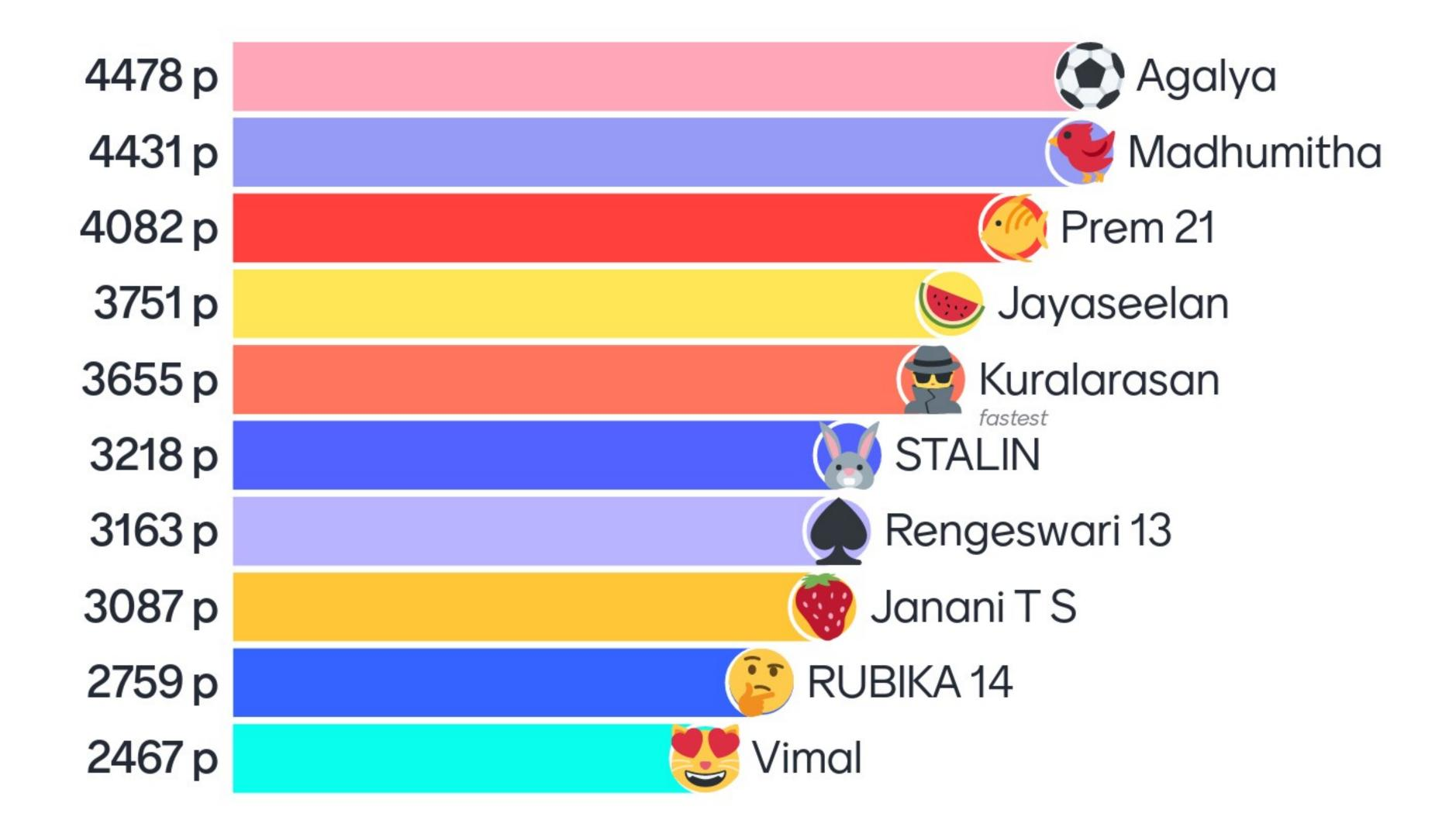
Mentimeter

Which of the following is a function of GIS?



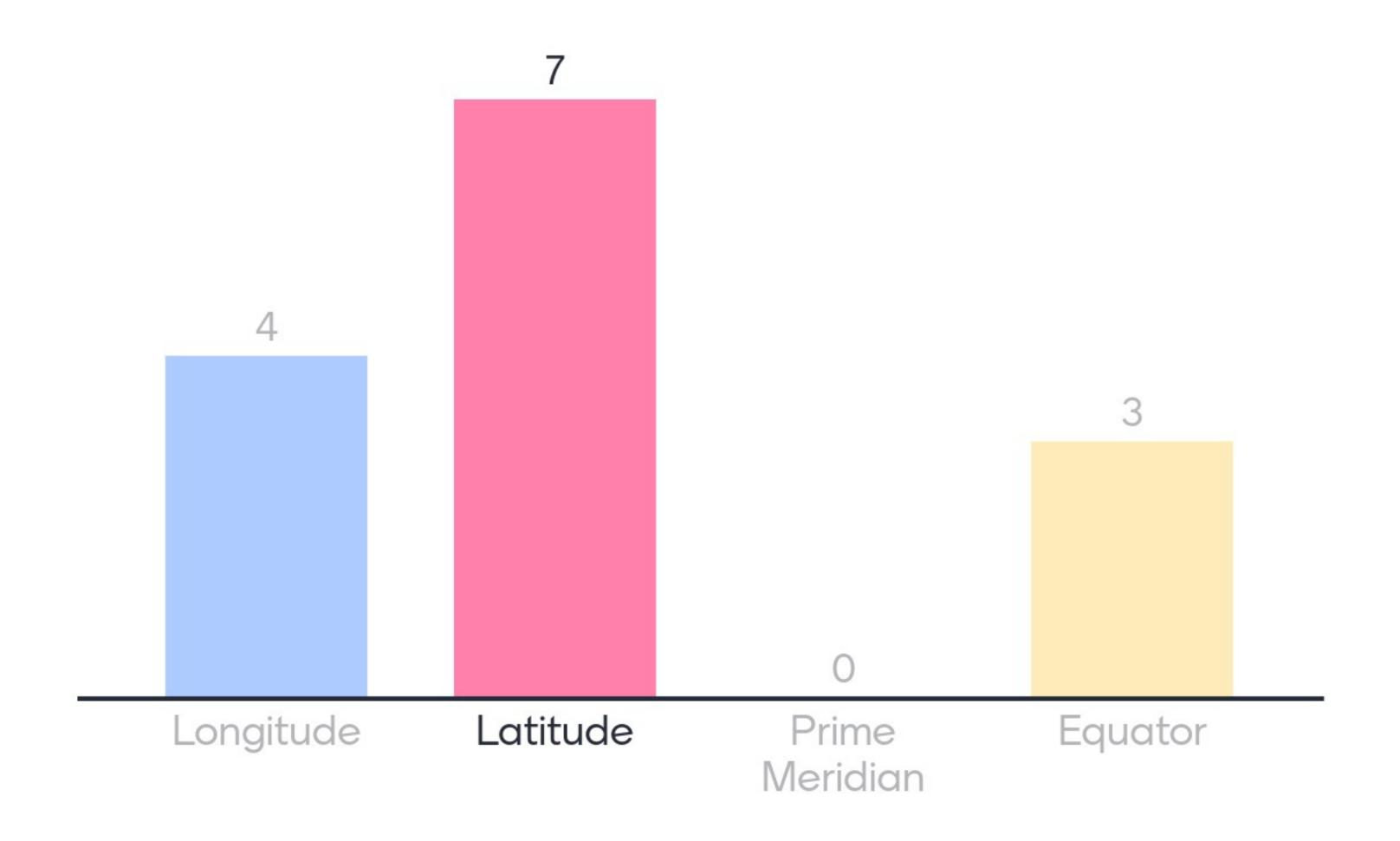


Leaderboard



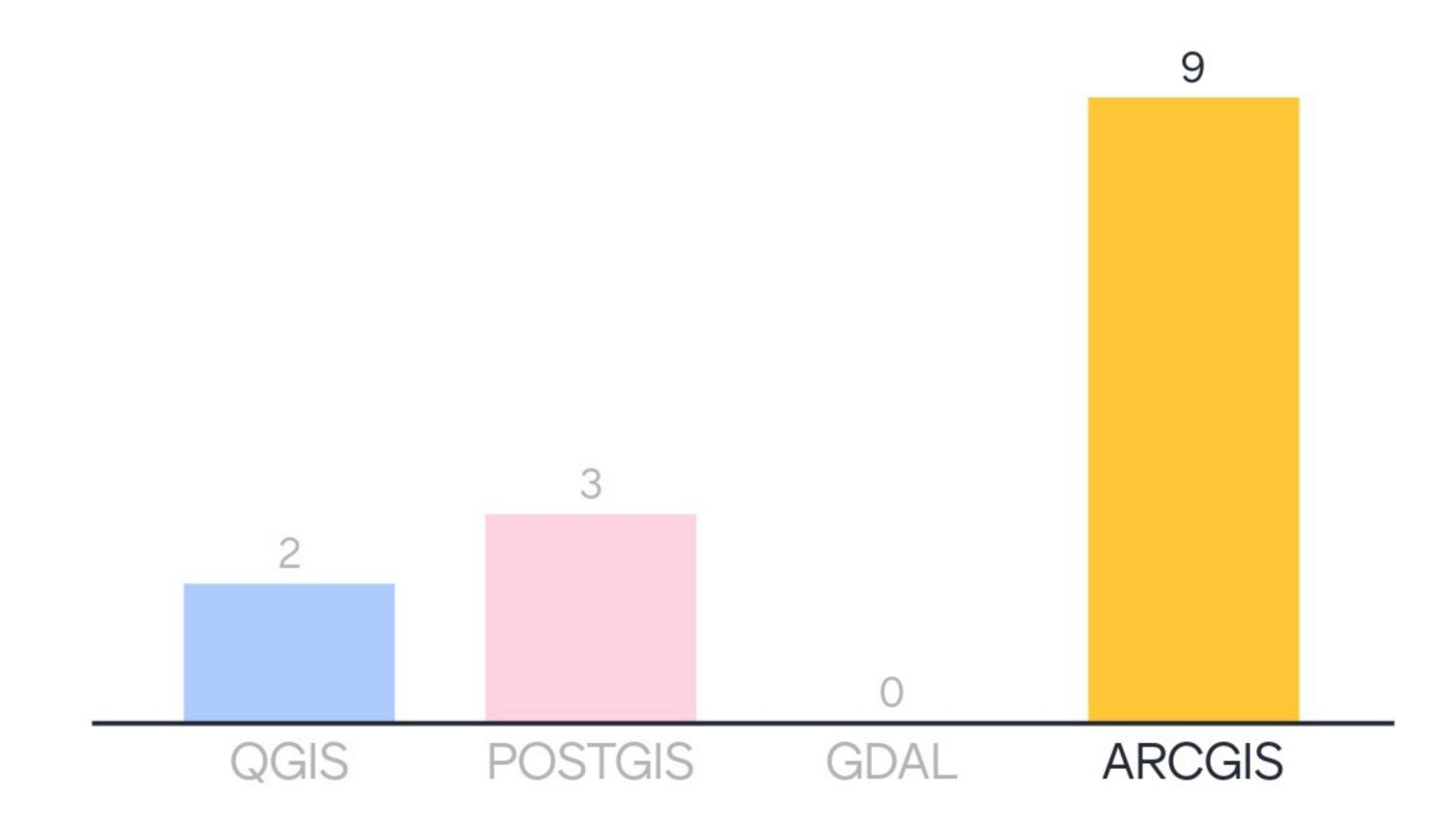


Imaginary lines that run horizontally around the globe is called ____



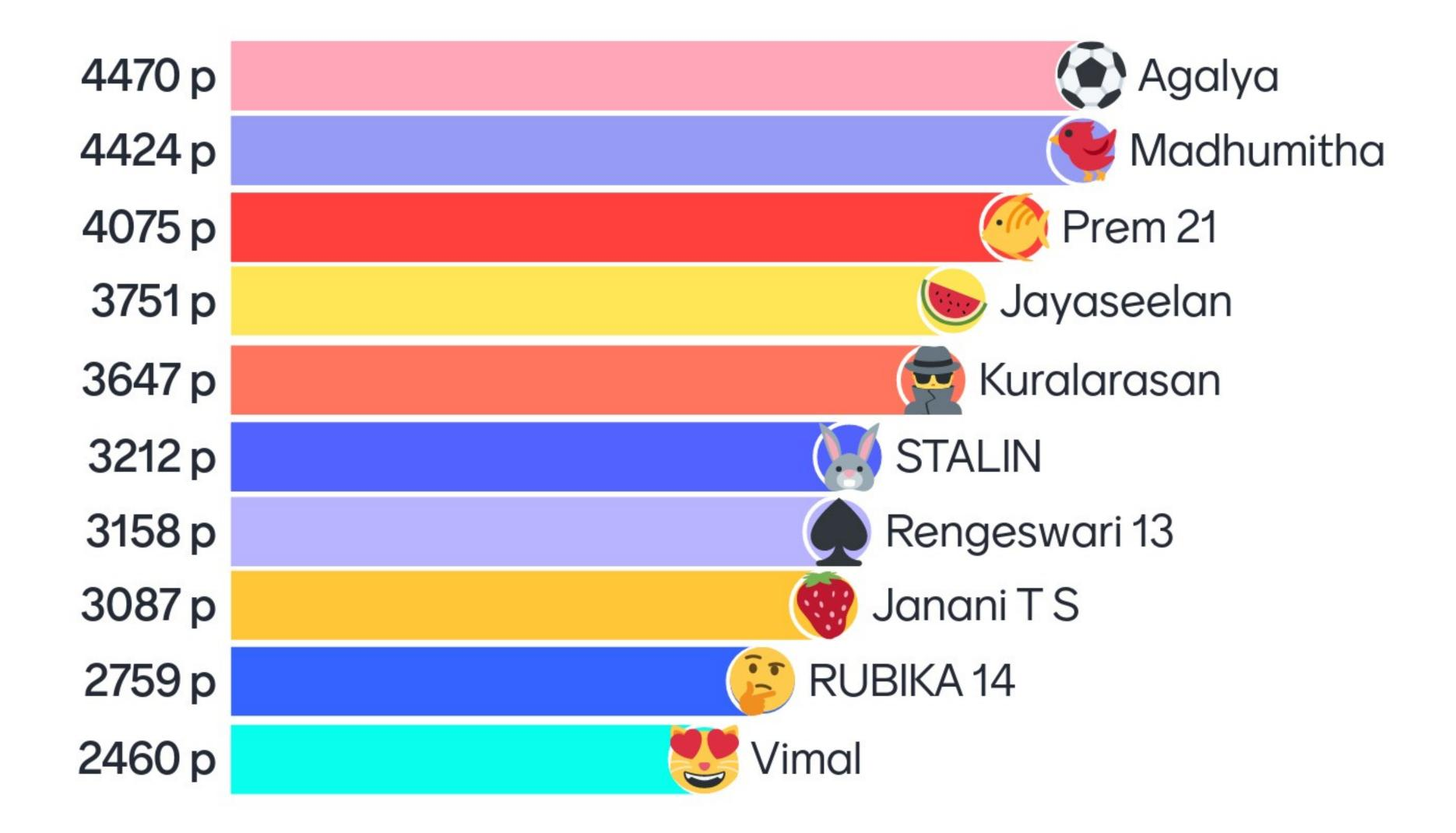


Which of the following is a Proprietary software?






Leaderboard











THANKYOU

